A Tree's Strength Is Its Trunk: IIIF as Core Operational Infrastructure

Esmé Cowles, Princeton University Mark Matienzo, Stanford University

CNI Membership Meeting December 4, 2020



Esmé Cowles

Princeton University Library

our digital library ecosystem

 using IIIF to integrate digital content



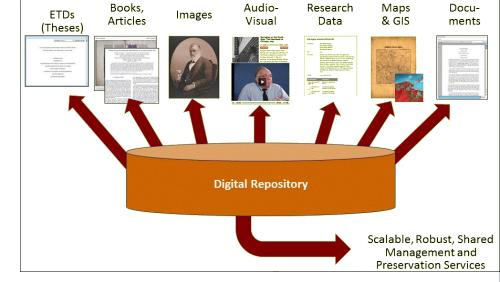
the problem with monoliths

- long-standing software
 development challenge
- complexity and inter-dependency undermine sustainability
 - different users with different needs

many proposed approaches for addressing these issues

the hydra model

- one "body", many "heads"
 - body: repository/storage
 - head: different use cases

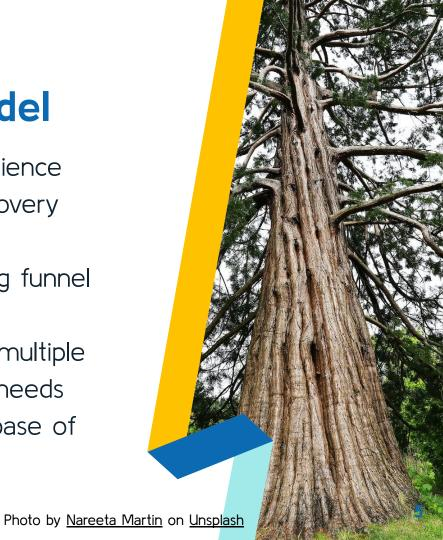


- some challenges:
 - staff and end users working in each head
 - multiple implementations of workflow, ingest
 - encourages silos: go the maps app to find maps

Source: https://samvera.org/samvera-flexible-extensible/hydracontentstructure4/

trunk and branches model

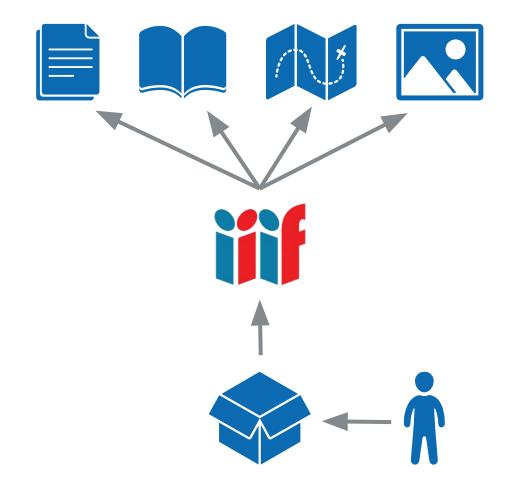
- organize applications based on audience
 - authentication, workflows, discovery criteria, scale, etc.
- base: workflows and object building funnel into one platform
- branches: discovery and access in multiple applications serving different user needs
- IIIF is the trunk that connects the base of the tree to the branches



IIIF, what it is & how it helps

- A family of APIs for working with digital content
- IIIF Image API
 - transform images on the server
 - clients only download what they need
- IIIF Presentation API
 - combines digital content with enough metadata to build a digital object





case study: a map of yosemite

a paper map that has been scanned, accessible in different contexts:

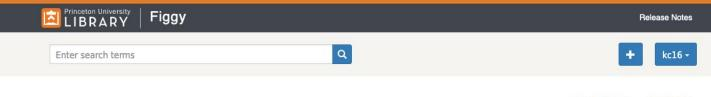
- Library Catalog, with other print and digital resources
- Digital Collections showcase, along with thematically-related items
- Maps Portal, along with other maps and geodata



	-iggy						Release N
6374507		٩					+ kc1
Limit your search		You searched for: 6374507	×				Start Over
Collections	>	1 entry found			Sort by relev	ance 🔻 🗸	20 per page
Type of Work	~						
Map Set	1	1. Yosemite : Wawona Point	a route via Maripo	sa Big Trees	s, Inspiratio	n Point a	nd Glacier
Subject	>		Creator:	Yosemite Sta Turnpike Con	-	Cook	kmark
Language	>		Source Metadata	6374507	,		
State	~		Identifier:				
complete	1		Identifier:	ark:/88435/0	c483m816		
complete			State:	complete			
complete				HMC01.6651			
Rights	>		Call Number:				
	>		Call Number:	Electronic Re			
Rights			Call Number:				
Rights Has Structure	>		Call Number:				

Figgy

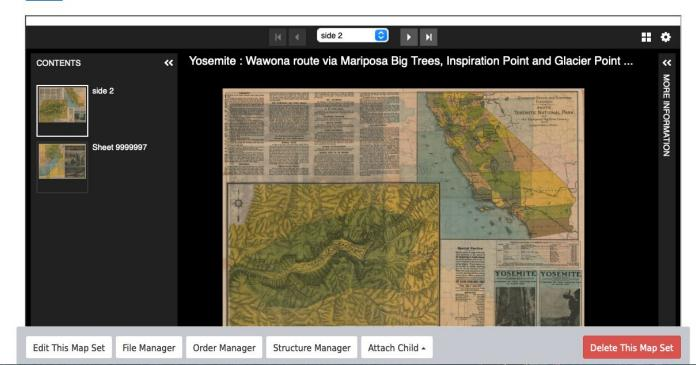
Date



Back to Search Start Over

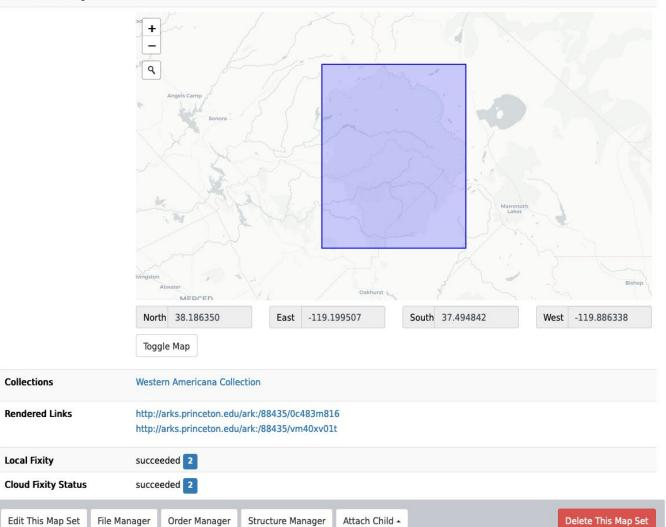
Yosemite : Wawona route via Mariposa Big Trees, Inspiration Point and Glacier Point ...

Claim



Figgy





Figgy

Review and Approval	
Actions Complete Published and accessible according to access control rules Takedown Formerly-published but suppressed from display Flagged In need of attention, but still accessible according to access rules	Review comment Submit Previous Comments

Related Resources

Thumbnail	Title				Date Uploaded	Visibility	Actions
		mite : Wawona rout Glacier Point [side 1	e via Mariposa Big Tree]	s, Inspiration Point	02/23/18 11:51:14 PM UTC	open	View Edit Detach
	our distance of the	mite : Wawona rout Glacier Point [side 2	e via Mariposa Big Tree !]	s, Inspiration Point	02/23/18 11:51:16 PM UTC	open	View Edit Detach

Figgy

Keyword + yosemite				Q Advanced S	earch	Bookmarks (0)	Course Reserves
っ Start over Edit search yosem	nite 🗙	Format > Map	×	Subject: Topic > Yosen	nite National Park (Calif.)	×	
Limit your search		« Previous	Next	» 1 - 20 of 25 🔊	Sort by relevance •	20 per page 👻	Bookmark all
Access	~	1 Vacamite		wona routo via M	ariposa Big Trees, In	coirction Point	Bookmar
In the Library	24	and Glacier			anposa big irees, in	spiration Point	BOOKINA
Online	10			urnpike Company [Brow	wse]		
Library	>	San Francisco	: Yosen	nite Stage & Turnpike C	o., [ca. 1904]		
Format	~	On-site acces Online		Special Collections - H e map (side 1): Digital	istoric Maps Collection » F	HMC01.6651 💡	
Ше Мар 🗶	25				ark, California / Natio	onal Park	🗌 Bookmar
Publication year	~	Service, U.	S. De	prtment of the Int	erior.		
1896 - 1944 Limit				al Park Service [Browse National Park Service, [U @
• •			Firesto 8/15/2		nt Documents Collection (DOCS) » I 29.6:Y	
		3. Yosemite	e, CA	[cartographic mat	erial]		Bookmark
		[Berkeley Cali	if 1 · Wil	derness Press, 1979.			

Catalog

63





Yosemite : Wawona route via Mariposa Big Trees, Inspiration Point and Glacier Point ... [map].

Author	Yosemite Stage and Turnpike Company [Browse]
Format	Мар
Language	English
Published/Created	San Francisco : Yosemite Stage & Turnpike Co., [ca. 1904]
Description	(W 124°28'00"W 114°07'00"/N 40°00'00"N 32°31'00"). (W 122°00'00"W 119°00'00"/N 38°32'00"N 37°15'00"). 3 maps on 1 sheet : col., both sides; 57 x 41 cm. or smaller, sheet 58 x 78 cm.

See also

Find in other libraries from OCLC Worldcat.org

Available Online

See the map (side 1): Digital content

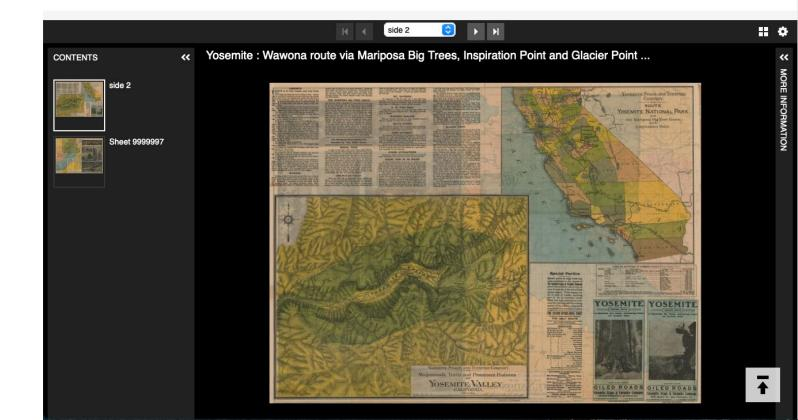
See the map (side 2): arks.princeton.edu

Copies in the Library

Location	Call Number	Status	
Special Collections - Historic Maps Collection Where to find it 9	HMC01.6651 Browse related items	On-site access	Reading Room Request



Map the	hap of tosenite hadolar rark, canorna
	Wagonroads, trails and prominent features of Yosemite Valley, California
	Route, Yosemite National Park
OCLC	228720480
International Standard	HM 2011-26
Recording Code	
Other views	Staff view



Catalog

Digital PUL


All

Selections from Princeton's Digital Repository

Keyword -Search

X





Building Exhibits in Digital PUL

Ho! For the Open Country



In Pursuit of the Picturesque



Gutenberg & After

Digital Collections









Photography & the American Photography & the American West

Native American History

Mormon Americana

The College of New Jersey began acquiring books and other materials about the trans-Mississippi West long before Western Americana was collectible and well before the 1890 U.S. Census announced the closing of the American frontier. Some accounts of early explorations, such as Jonathan Carver's Travels through the Interior Parts of North America (1784), came to the college in 1812 with the purchase of John Witherspoon's former library. The 1884 subject catalog of the college library lists several government publications on the exploration of the American West, such John C. Frémont's Report of the Exploring Expedition to the Rocky Mountains, Oregon, and North Carolina (1845) and F. V. hayden's Annual Reports of the Geological and Geographical Survey of the Territories (1874–1878). More notable, however, for their early inclusion in the holdings of the college are several collections of documentary photographs of the American West taken from the 1850s through the 1890s.

Learn more about the history of the Western Americana photograph collections

Digitized Collections



Digital Collections







Above the clouds on Eagle Peak, Yosemite Valley, California, U.S.A. = Encima de las nubes en el pico Eagle, Valle Yosemite, California, U.S.A

Bookmark



Yo-semite Valley photographic views : falls and valley of Yo-semite in Mariposa County California / executed by C.E. Watkins, San Francisco

Bookmark



Compiled map of existing and proposed roads to Yosemite Valley, 1899

Bookmark



Yosemite : Wawona route via Mariposa Big Trees, Inspiration Point and Glacier Point ...

Bookmark



Yosemite National Park, showing boundaries established by act of Congress : approved June 11, 1906

Bookmark



Yosemite National Park, showing changes in boundaries recommended by commission appointed pursuant to act of Congress : approved April 28, 1904

Bookmark

Digital Collections

Princeton University Digital Maps & LIBRARY Geospatial Data

Search...



Browse All

See all records and filter results by dragging, zooming, or searching for locations on the map.



Scanned Maps

Scanned historic, geoscientific, topographic, and bathymetric maps and charts.



Vector Data

Data representing geographic features as points, lines, and polygons.



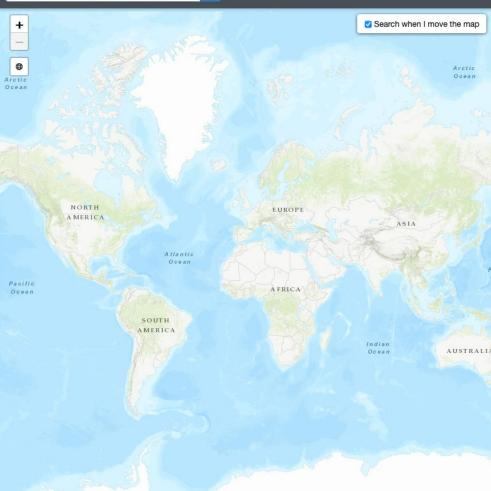
Sanborn

Detailed building maps of cities and towns created by The Sanborn Map Company.



Raster Data Pixel-based data such as aerial photographs, satellite imagery, landuse maps, and

elevation.



Maps Portal

Digital Maps & LIBRARY Geospatial Data

showing changes in boundaries recommended by commission appointed pursuant to act of Congress : approved April 28, 1904. TIFF. [Washington : s.n.], 1904 (Washington : The Norris Peters Co.). princeton-r207tr66k. Relief shown by shading and spot heights. "Map 1 exhibit A." "S. Doc. 34 58 3." "To accompany report of commission dated August 31, 1904.".

12. Yosemite : Wawona route via Mariposa Big Trees, Inspiration Point and Glacier Point ...

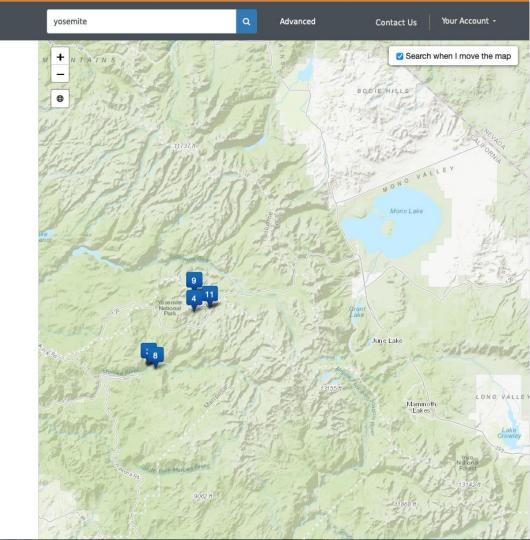
Marco Yosemite : Wawona route via Mariposa Big Trees, Inspiration Point and Glacier Point ... San Francisco : Yosemite Stage & Turnpike Co., [ca. 1904]. princeton-0c483m816. Yosemite Stage and Turnpike Company. Relief shown by hachures and spot heights. Panel title. Insets: photographs of Yosemite. "Drawn by J.C. Henkenius." Originally issued folded to 20 ...

13. Compiled map of existing and proposed roads to Yosemite Valley, 1899

Image: Second secon proposed roads to Yosemite Valley. 1899. TIFF. [Washington? : G.P.O.?], 1899. princeton-df65v9779. Relief shown by spot heights. In upper margin: Yosemite National Park Commission 1899. In lower margin: S. Doc. 155-56-1. From: Report of the Commi...







14. A map of California with descriptive notes

Key Benefits

- Build digital objects in one place
- Share ingest & workflow functionality
- Reuse digital content in multiple contexts to meet user needs





Mark Matienzo

Stanford University Libraries

our digital library ecosystem

 using IIIF to integrate digital content across and beyond the institution

IIIF as the trunk at Stanford

- Supporting evolving needs and technical concerns
- Leveraging content across and outside the organization
- Reuse across contexts



Evolution of a "generic" viewer

- Provided by delivery environment
- Separation of concerns allows managing change in implementation and specifications
- All the while leveraging + supporting IIIF



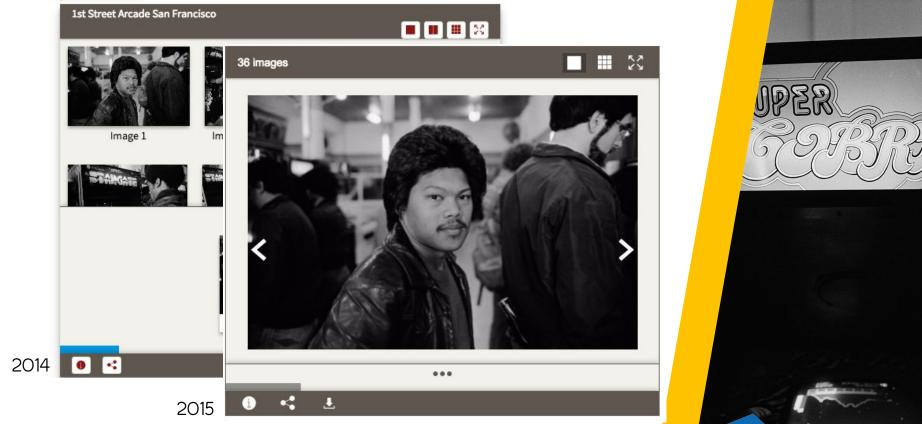




CREDIT O

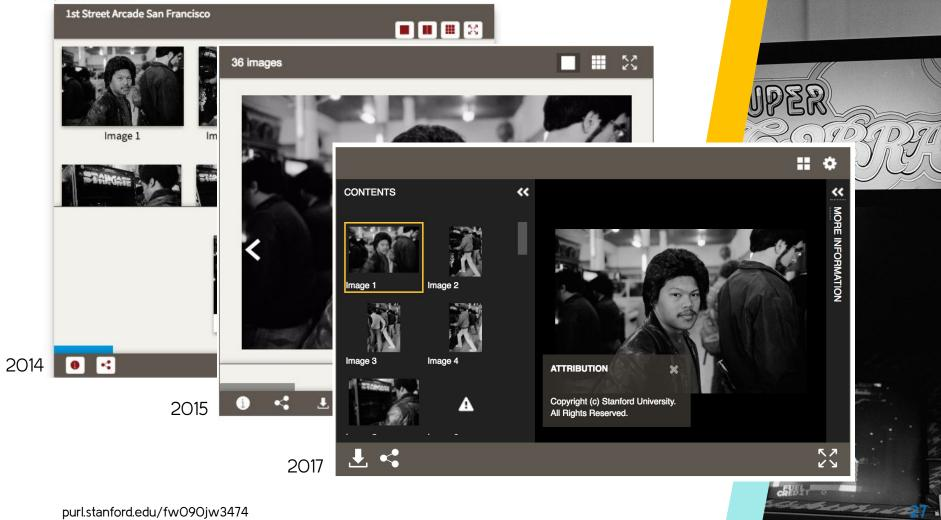
Barra 25

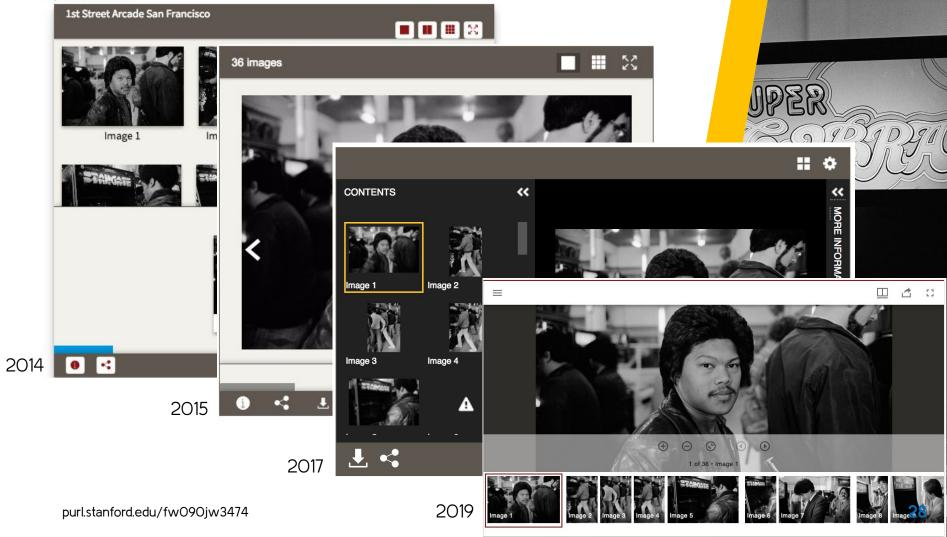
purl.stanford.edu/fw090jw3474



purl.stanford.edu/fw090jw3474






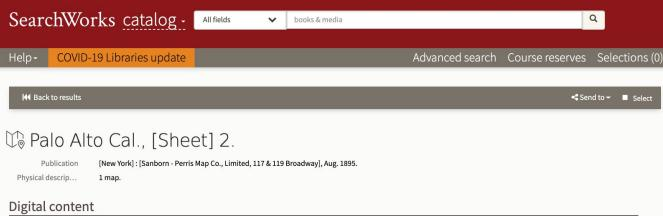


Supporting different user needs

... means supporting viewing experiences:

- "Generic" image viewing
- Comparison
- Document viewing
- Interactive experiences (e.g. in hybrid "phygital" exhibits)







Catalog

Tools

Bookmark

Citation ■ Email

EarthWorks

tart Over	Back to Search
-----------	----------------

« Previous | 5 of 8 | Next »

Palo Alto Cal 涵 S 🗬

Author(s)	Sanborn Map Company
Description	Bar scale on map given in "Feet". Compass rose indicates north toward upper left of sheet. Shows streets and bulidings, some labeled according to individual rooms.
Publisher	[Sanborn - Perris Map Co., Limited, 117 & 119 Broadway]
Place(s)	California, Palo Alto, California, Santa Clara County (Calif.), and Palo Alto (Calif.)
Subject(s)	Fire risk assessment
Held by	Stanford
More details at	https://purl.stanford.edu/tw742yr8951
Use and reproduction	Image from the Map Collections courtesy Stanford University Libraries. This item is in the public domain. There are no restrictions on use. If you have questions, please contact Branner Earth Sciences Library & Map Collections at brannerlibrary@stanford.edu.
Copyright	This work has been identified as being free of known restrictions under copyright law, including all related and neighboring rights. You can copy, modify, distribute and perform the work, even for commercial purposes, all without asking permission.
License	(C) Intercontern Public Domain Mark 1.0

Embedded Content



Maps Portal

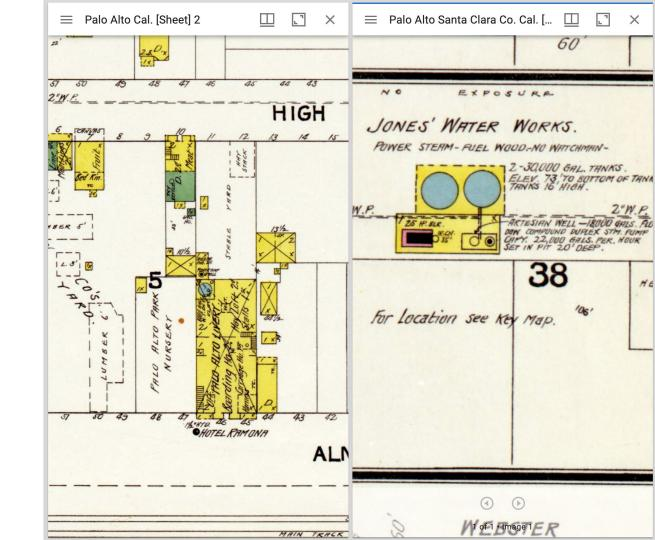
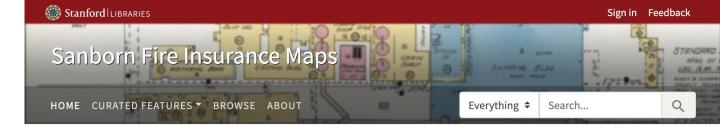


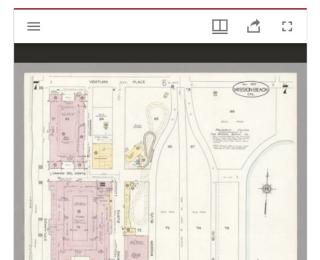
Image comparison



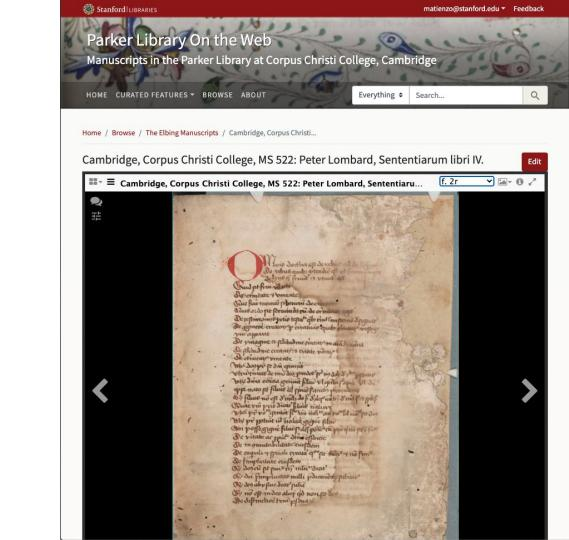
Fire insurance maps are produced to provide information to insurers about the composition and use of buildings in order to provide correct underwriting of policies. These maps, primarily produced in the United States by the Sanborn Company, are now historically important documents of the towns and cities from the start of the late 19th Century. The maps include: building footprints; building material shown by color, height and number of stories; features such as doors, windows, chimneys, and elevators; address and lot lines; uses such as dwellings, hotels, churches, and chicken coops; street widths, water pipes, hydrants, and cisterns, and occasionally the ethnicity of the occupants. These maps are now heavily used to study the history of a place by historians, genealogists, urban planners, and ethnic studies. Stanford Libraries holds maps mainly of California and has scanned those that are out of copyright.

Mission Beach, California 1929

Mission Beach in San Diego County, California has long been a tourist destination. Mission Beach Amusement Center, shown here, was built by business mogul John D. Spreckels in 1925 in hopes of stimulating development in the area where he owned real estate. Only two structures remain from the original park, the wooden Giant Dipper roller coaster and the Natatorium. The roller coaster was restored in 1989-1990 and was designated a National Historic Landmark on July 4, 1990. The Natatorium, designed by architect Frank Walter Stevenson, was built in 1925 and originally was filled with seawater. The building had a retractable roof to allow for indoor and outdoor swimming. The Natatorium, now called The Plunge, is under restoration with an expected completion in 2019. The original park included a ballroom capable of holding 5,000 dancers, a roller skating rink, a merry-go-round, a fun house, and a "wonderland." Belmont Park now is a full-fledged amusement park with rides, swimming, and a boardwalk.



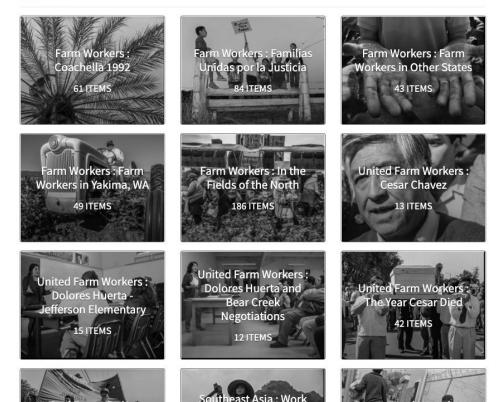
Online exhibits



Online exhibits



Home / Browse




Online exhibits

Adding new features

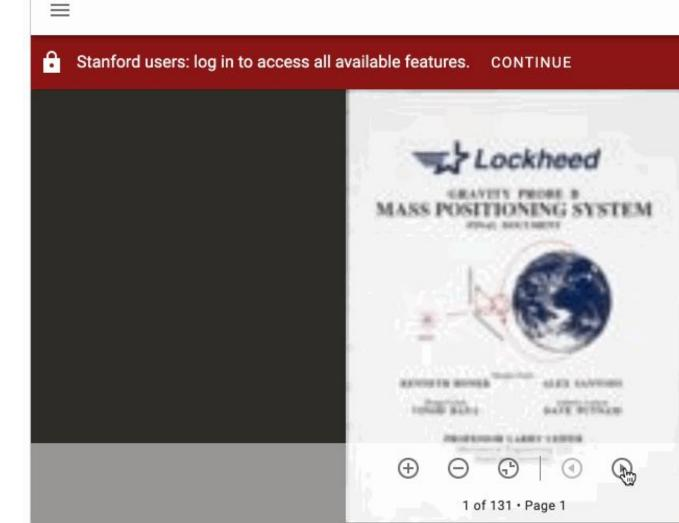
- Searching within an item's full text
- Emerging authentication needs





- 26 On 13 December 2001, the Public Prosecutor transferred to the Court a summary autopsy report on bodies exhumed in East Timor from February 16 to August 26, 2000.
- 27 On 8 February 2002, the Public Prosecutor, the accused and their legal representatives, upon being called, attended at the hearing. After opening the session, the court asked the parties whether they were ready for the trial, in which case the Court will go ahead with the opening statement of the Public Prosecutor. All the parties told the Court that there were ready, however, the Public Prosecutor raised the issue of submission of what kind of evidence the defense intends to present for the trial. The defense replied that there were still trying to meet the witnesses and looking for the evidence to submit to the Court. The Court ordered the defense to submit what kind of evidence and witnesses to present for the trial by the 15th February 2002. The Court postponed the trial hearing of the case to 22 February 2002. As 22nd February 2002 was a UN holiday, the hearing of the case was postponed on 4 March 2002.
- 28 On 15 February 2002, the defense of the 3 accused persons submitted the list of their witnesses. The Defense of Sabino Gouveia Leite submitted a list of 3 witnesses composed of Manuel Ana Rosario Da Costa, Joaquim Moniz, and Pedro Noronha.
- 29 On 25 January 2002, the Public Prosecutor submitted the original letter from Sabino Gouveia Leite to Jose Gouveia Leite dated 6 may 1999.
- 30 On 20 February 2002, the Pubic Prosecutor filled an application for leave to further amend the indictment against the accused persons, pursuant to Section 32 of UNTAET Regulation 2001/25. The application was reiterated during the trial hearing on the 4th March 2002, where the prosecutor explained the content of the motion to further amend the indictment. The Court decided to grant leave to the Public Prosecutor to amend the indictment on the 27th March 2002 and decided that the proposed amendment be part of the indictment.
- 31 The ordinary trial was scheduled on the 5th March 2002. It was conducted over 15 Sessions (From 5 March 2002 until 20 November 2002).
- 32 On the 5th March 2002, the Public Prosecutor delivered his opening statement and read out the indictment in an open hearing. The Defendant Sabino

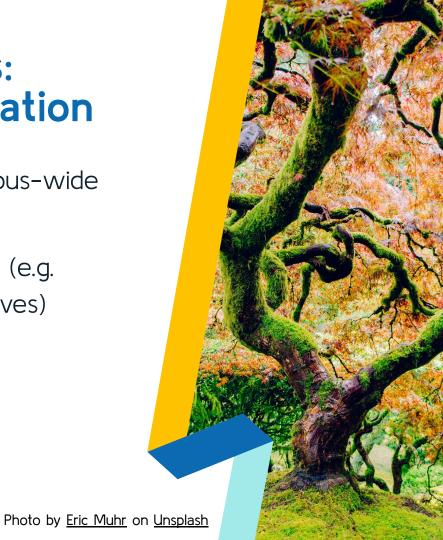
Full text search



Authentication

Leveraging many trunks: encouraging implementation

- Stanford Digital Repository as campus-wide service
- Other implementations on campus (e.g. Hoover Institution Library and Archives)
- Working with external resources



Q

Andy Warhol Photography Archive Contact Sheets: 1976 - 1987

HOME BROWSE SELECTED NEGATIVES: WARHOL'S NEW YORK, 1984 ABOUT Everything ◆

Limit your search

Date	>
Торіс	>
Region	>

From 1976 until his death in 1987, Andy Warhol (U.S.A., 1928-1987) was never without his camera. He snapped photos at discos, dinner parties, flea markets, and wrestling matches. Friends, boyfriends, business associates, socialites, celebrities, and passersby all captured Warhol's attention.

Drawing on a trove of over 3,600 contact sheets featuring 130,000 photographic exposures acquired in 2014 from The Andy Warhol Foundation for the Visual Arts, Inc., the images document Warhol's daily life. The collection features candid portraits of celebrities and artists of the era including: Jean-Michel Basquiat,



Search...

Truman Capote, Jimmy Carter, Martha Graham, Halston, Keith Haring, Debbie Harry, Bianca Jagger, Grace Jones, Jackie Kennedy, Liza Minnelli, Dolly Parton, Robert Rauschenberg, Elizabeth Taylor, Diane Von Furstenberg, and more.

Campus partners using SDR

This collection of Warhol's contact sheets – printed thumbnails from a roll of film – represents the complete range of the American artist's black-and-white photographic practice from 1976 until his unexpected death in 1987.

Click on "Topic" in the left-hand sidebar to see a list of people, places, and subject terms in the collection.

Stanford University



Enter keyword(s)

-MY COLLECTIONS

Q

Digital Collections > Works > Photograph of leafy tree on grassy lawn with body of water in the distance



Collection Structure:

Item Title:

Contributor:

Subject(s):

Country of Origin:

Russia

Leonid Andreyev miscellaneous papers > Color glass autochromes > Photograph of leafy tree on grassy lawn with body of water in the distance Photograph of leafy tree on grassy lawn with body of water in the distance **Collection Title:** Leonid Andreyev miscellaneous papers Andreyev, Leonid (1871-1919) 1900/1919? Date Created: Russia

CITE SHARE API

RDF Format XML Format **JSON** Format **IIIF** Format

Other implementations



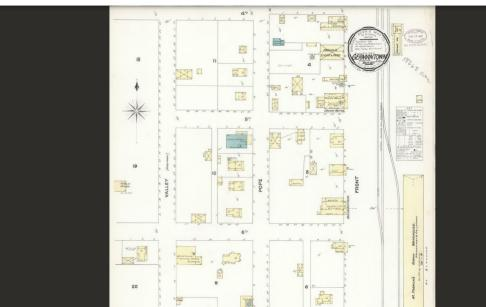
Edit

53

Home / Search results / Sanborn Fire Insurance Map...

Sanborn Fire Insurance Map from Germantown, Glenn County, California.





External content (from LOC)

Reuse across contexts

- IIIF (and oEmbed) provide "seams" for content across our platforms, allowing technical and visual consistency
- Allows for a greater return on investment in digitization and platform/infrastructure development



Thank You!

Esmé Cowles: escowles@princeton.edu Mark Matienzo: matienzo@stanford.edu CNI Membership Meeting December 4, 2020